REQUEST FOR BOARD ACTION

HENDERSON COUNTY

Zoning Board of Adjustment

MEETING DATE: August 28, 2013

SUBJECT: Variance Application (V-13-01) 291 Spring Place Drive

PRESENTER: Toby Linville, Code Enforcement Director

ATTACHMENTS:

- 1. Staff Report
- 2. Photographs
- 3. Site Plan

SUMMARY OF REQUEST:

The applicants are requesting a variance to have the setbacks for the property be set less than 10 feet so that the existing property lines can be realigned.

Staff requests the Board of Adjustment take action to approve, approve with modifications, table, or deny Variance-13-01.

Suggested Motion:

I move that the Board of Adjustment approval/deny variance application V-13-01 because it meets the requirements of the Land Development Code to grant a variance.

There are practical difficulties or unnecessary hardships in carrying out the strict letter of this Chapter, as demonstrated by:

1. The fact that, if the *applicant* complies with the literal terms of this Chapter, he/she cannot secure a reasonable return from, or make a reasonable *use* of, the property.

2. The hardship of which the *applicant* complains results from unique circumstances related to the *applicant's* land.

3. The hardship is not the result of the *applicant's* own action.

b. The *Variance* is in harmony with the general purpose and intent of this Chapter and will preserve its spirit.

c. The Variance will secure the public safety and welfare and will do substantial justice.

d. The *Variance* shall not be based on the existence of a *nonconforming use* of neighboring land or *structures* in the same district, or permitted *nonconforming uses* in other districts, and shall in no way constitute a reason for the requested *Variance*.

e. The *Variance* shall not allow for an increase in density for the purposes of subdividing the land that would otherwise not be permitted by the applicable zoning district or *subdivision* regulations.



1 <u>Committee Request</u>

- 1.1. Applicant: Danny Sharpe
- 1.2. **Request:** Variance Request
- 1.3. **PIN:** 9650-79-1698
- 1.4. Size: 0.17 acres +/-
- 1.5. Location: The subject area is off Spring Place Drive

1.6. Variance Requirements:

G. Quasi-Judicial Proceeding. The concurring vote of four-fifths (4/5) of the *ZBA* shall be necessary to grant a *Variance*. Any approval or denial of the request must be in writing and permanently filed with the office of the *ZBA* and with the Administrator as public record.

(1) Standards of Review. The ZBA shall not grant a Variance the effect of which would be to: (1) allow the establishment of a *use* not otherwise permitted in a general *use district*, (2) extend physically a *nonconforming use* of land or (3) change the district boundaries shown on the Official Zoning Map. No Variance shall be granted or considered where the fact that the property could be used more profitably is the reason for the request for the Variance. The following written findings must be made in order for the ZBA to grant a Variance:

a. There are practical difficulties or unnecessary hardships in carrying out the strict letter of this Chapter, as demonstrated by:

- 1. The fact that, if the *applicant* complies with the literal terms of this Chapter, he/she cannot secure a reasonable return from, or make a reasonable *use* of, the property.
- 2. The hardship of which the *applicant* complains results from unique circumstances related to the *applicant*'s land.
- 3. The hardship is not the result of the *applicant's* own action.

b. The Variance is in harmony with the general purpose and intent of this Chapter and will preserve its spirit.

c. The Variance will secure the public safety and welfare and will do substantial justice.

d. The *Variance* shall not be based on the existence of a *nonconforming use* of neighboring land or *structures* in the same district, or permitted *nonconforming uses* in other districts, and shall in no way constitute a reason for the requested *Variance*.

e. The *Variance* shall not allow for an increase in density for the purposes of subdividing the land that would otherwise not be permitted by the applicable zoning district or *subdivision* regulations.

(2) Conditions. The *ZBA* may, in granting a *Variance*, prescribe: (1) additional conditions; (2) additional safeguards; (3) a time limit within which the action for which a *Variance* is sought shall be begun; (4) a time limit within which the action for a *Variance* is sought shall be completed; and (5) a time duration within which construction, operation or installation shall commence on the project for which the *Variance* was obtained.

H. Variance Validity. Upon issuance of a *Variance*, the *applicant* shall have 12 months within which (unless otherwise specified by the *ZBA*) to commence construction, operation or installation. If construction, operation or installation is commended within the specified time period the *Variance* shall continue in force as long as the *structure*, operations or installation remains.

(1) Variance Revocation. If construction or operation is not commenced within 12 months (or other specified time period), the *Variance* shall no longer be valid.

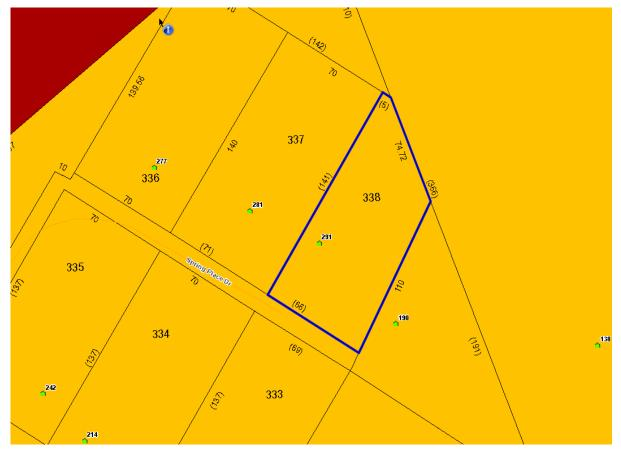


Map A: Aerial Photo/ Pictometry

2. Current Conditions

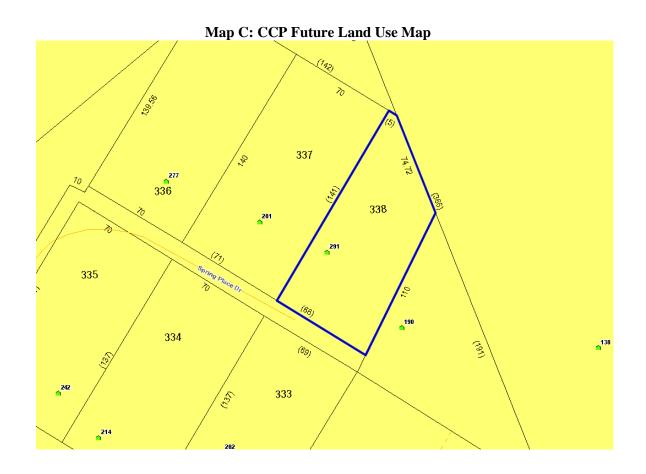
2.1 Current Use: The parcel currently has a single wide manufactured home as the primary dwelling.

- 2.2 Adjacent Area Uses: The surrounding properties are residential.
- 2.3 Zoning: The current zoning of surrounding properties is Residential-1 (R1).



Map B: Current Zoning

- **3.** <u>Floodplain /Watershed Protection:</u> The property is not located in a Special Flood Hazard Area. The property is not in a Water Supply Watershed district.
- Water and Sewer: This property is served by public water and private septic system.
 Public Water: City of Hendersonville
 Public Sewer: N/A



5. <u>Staff Comments</u>

The 2020 CCP: The CCP Future Land Use Map places the Subject Area in the "Urban Service Area" classification. The text and map of the 2020 CCP suggest that the Subject Area would be more suitable for the following:

1. The Urban Services Area is that area within which most urban services and urban scale development is currently concentrated, and within which such development should generally be concentrated through the year 2020.

2. Growth and development will be proactively managed through extensive planning. Much of the USA falls within municipal planning jurisdictions and will be managed by those jurisdictions. Land use planning for areas falling within the County's jurisdiction should be comparable and compatible in its approach and intensity with planning conducted within the various municipal jurisdictions.

6. Staff Recommendations

Staff's position at this time, under the guidelines of current plans, policies and studies, is that they support the application. The owner faces a hardship in that the current setbacks were not in place when the buildings were built.

	Parcel Information		
Listed To:	PANIAGUA, RICARDO B	Jurisdiction:	UNINCORPORATED
Mailing Address:	PO BOX 2259	Tax District:	07 Mountain Home Fire
Mailing City, State, Zip Code:	HENDERSONVLLE, NC 28793	County Zoning:	R1
Physical Address:	0 SPRING PLACE DR	Flood Zone:	Zone X, Not Shaded (Areas outside of the floodplain)
Physical Address Zip:		Watershed:	
Parcel Number:	9970293	Protected Ridges Buffe	er
PIN:	9650791698	Perennial Streams:	
Neighborhood:	MOUNTAIN HOME	Soils:	Hayesville loam, 7 to 15 percent slopes
Assessed Acreage:	0.1700	Agricultural District	
Deed:	1356/128	Future Land Use	Urban Service Area
Date Recorded:	04/02/2008		

Report on:

281 Spring Place Drive

I visited the above-noted property on July 12, 2013 with Danny Sharpe of Clayton Homes.

I was able to locate the portions of the septic system that were <u>closest</u> to the property-line between this lot and the adjacent lot, 291 Pleasant Place Drive. The septic tank and the "header ditch"* are the closest to the common line; the tank being 19-feet and the "header ditch" 13-feet.

With this information a revised/resurveyed property-line would encroach on the 10-foot required setback from a septic system to a property-line and would violate state rules.

The options given in the previous report do not appear to be viable with the exception of obtaining a zoning variance for the mobile-home at 291. Should such a variance be allowed, the encroachment onto the septic system will have to be corrected. A permit-change will need to be made, a fee of \$250 be paid, the site evaluated and, if permitted, the system altered to meet setbacks. The encroachment by the drive-way and concrete slab will also have to be corrected.

This variance could be conditional to the effect that it is in effect as long as the current home is in place. At such time as the lot is vacated, a smaller home would be mandated subject to meeting <u>all</u> requirements for Health, zoning etc. This last part is just a suggestion.

I regret that there appear to be no other options. Should there be further questions, feel free to call me.

Sincerely,

Jerry R. Robinson REHS

Application No. HENDERSON COUNTY VARIANCE APPLICATION FORM GENERAL INFORMATION 210 Date of Application: Previously Submitted (Circle One): Yes **Date of Pre-Application Conference:** Site Plan Attached (Circle One): Yes No PARCEL INFORMATION Spring Property Address Deed Book/Page: Acreage: ()700 PIN: 965079169 136 Fire District: M-In HUND Watershed: Floodplain: Zoning District: N Driving Directions: 29 LAGL REASON FOR VARIANCE CHYM FRONT SETBACK (feet/foot) SIDE SETBACK (feet/foot) **REAR SETBACK** (feet/foot) PROPERTY OWNER CONTACT INFORMATION: 8261-233-4 Name: KICAVNO M | Maya hone: City, State, and Zip: +V Address: 291 Opring PL Applicant: Name: Prinny Phone: City, State, and Zip: Address: Agent: Name: PUNNY Show tin Humphone: 828 776 052 HWY City, State, and Zip: Hvlle Address: 100115 Ashon Agent Form (Circle One): 9 Phone: 828-609-5198 Jac Pacity, State, and Zip: Fart Flat Park 1 Plan Preparer: Name: Address: 403

P. 1

No. 4771

SITE PLAN REQUIREMENTS

Jul. 29. 2013 8:51AM

695 1145

Site plan of property showing existing structures, natural features (i.e. streams, ponds, etc.) proposed building or addition and indicating distance from such to the edge of right-of-way (centerline for variance request in the R-40, WR, or SW districts) and to the side and rear lot lines, as applicable. It is required that the site be staked or flagged. The Zoning Administrator will take photos of the site and the staked or flagged area. Show placement of well & septic system and drain field if applicable and distances from structures.

NOTE: Site plan not to exceed 11 X 17 size. Anything submitted larger than 11 X 17, the applicant must provide 12 copies with the application form.

STANDARDS FOR REVIEW

The Zoning Board of Adjustment does not have unlimited discretion in deciding whether to grant a variance. Under the state enabling act, the Board is required to reach the following conclusions as a prerequisite to the issuance of a variance. State facts and argument in support of each of the following:

istalled

SECTIONS A & D MUST BE ANSWERED BY APPLICANT OR AGENT

- A. There are practical difficulties or unnecessary hardships in carrying out the strict letter of this Chapter, as demonstrated by:
 - 1. The fact that, if the applicant complies with the literal terms of this Chapter, he/she cannot secure a reasonable return from, or make a reasonable use of, the property. (It is not sufficient that failure to grant the variance simply make the property less valuable.)

if IM	re SUAVE	y parperty	ling	to he	11) 11
hime in	11 121	as from	a' to	31 AMAL	From
neichal	GRAFIC 1	illes	state 10	ALL NO	IT NP
DAIDONTY	ling b	a ull fra	M spoti	per leg	
traffer 11	-HVIE 61	C 10 11 0	an all parts	6	

2. The hardship of which the applicant complains results from unique circumstances related to the applicant's land. (Note: Hardships suffered by the applicant common with his neighbors do not justify a variance.

Unique personal or family hardships are i	rrelevant since a variance, if g		1.5
installer of home	is not uf	DUSINESS	thank
	SAMO SPAT		1111
WWW PV	SAIN SPOT	Prilly TO 2	108
MATAL AT PRESENT	nome	/	

3. The hardship is not the result of the applicants own action

nume installed

B. The variance is in harmony with the general purpose and intent of the Land Development Code and will preserve its spirit. (State facts and arguments to show that the variance requested represents the least possible deviation from the letter of the ordinance that will allow a reasonable use of the land and that the use of the property, if the variance is granted, will not substantially detract from the character of

the neighborhood.) SIM OWNAUS VI

C. The variance will secure the public safety and welfare and will do substantial justice. (State facts and arguments to show that, on balance, if the variance is denied, the benefit to the public will be

substantially outweighed by the harm suffered by the applicant) SINP

SECTIONS A & D MUST BE ANSWERED BY APPLICANT OR AGENT

D. The variance shall not be based on the existence of a nonconforming use of neighboring land or structures in the same district, or permitted nonconforming uses in other districts, and shall in no way constitute a reason for the requested variance.

stend

I certify that the information shown above is true and accurate and is in conformance with the Land Development regulations of Henderson County.

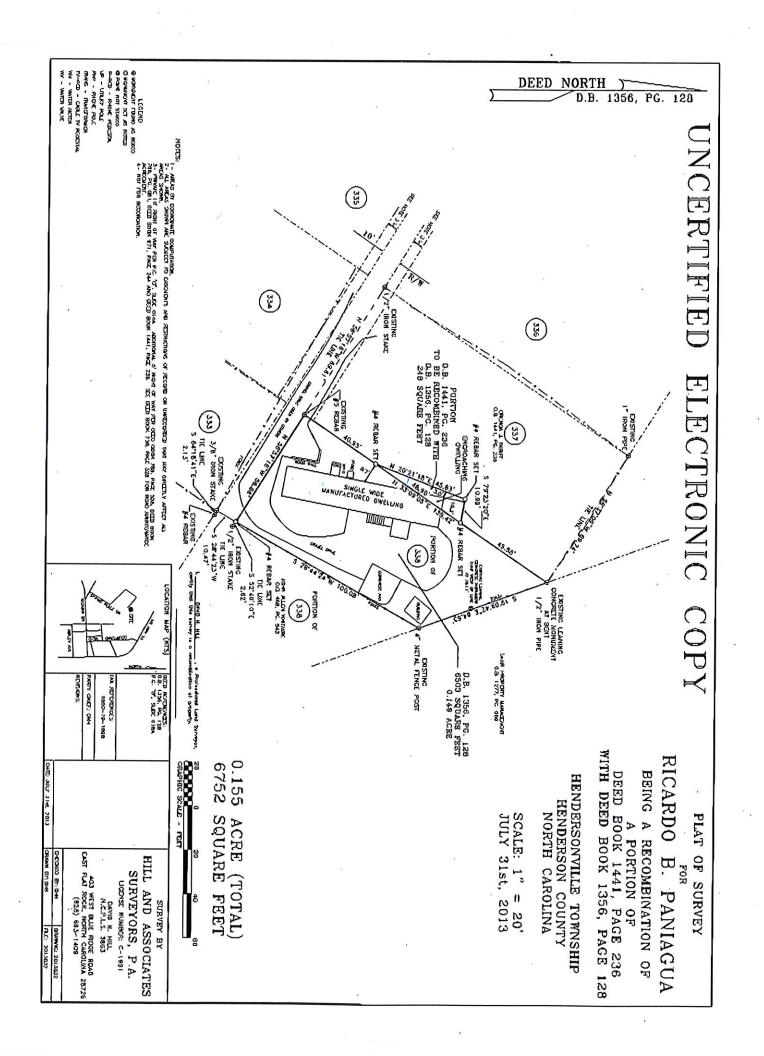
SWINDL DANNY 6 Print/Applicant (C wher of Agent) Signature Applicant (Owner or Agent) County Use Only

Method: _____ Received by: _____ Permit#:____

Fee: \$____

Paid:

HENDERSON COUNTY CODE ENFORCEMENT SERVICES APPOINTMENT OF AGENT FORM (OPTIONAL) owner of property located on (Name) (Street Address) recorded in and having a parcel identification number of (Deed Book/Page) (PIN) located in Henderson County, North Carolina, do hereby appoint (Agent's Name) to represent me in an application to the Code Enforcement Services (Agent's phone number) Department and authorize him/her to act as my agent in all matters, formal and informal except as stated herein, and authorize him/her to receive all official correspondence. I however understand that as the listed property owner, I must sign all affidavits and statements required by any applicable ordinance. (Property Owner) (Date)



PUBLIC

THE HENDERGIN COUNTY BOARD OF Adjustment WILL BOLD A PLOALS HEARING, TO CONDER A PLOALS HEARING, TO CONDER AN WITH BUILTS STORED WITH BUILTS STORED WITH A LOO N. AND G

WHEN: 8/28/13 4:00 PM

POSTED: 8/16/13 BY: JLM

For more information call: Zoning Dept. (828) 697-4857 or Planning Dept. (828) 697-4819 (TDD for the hearing impaired (828) 697









