### **REQUEST FOR BOARD ACTION**

### HENDERSON COUNTY BOARD OF COMMISSIONERS

MEETING DATE:	November 2, 2015
SUBJECT:	Conduct three (3) public hearings for assignment of new road names
PRESENTER:	Curtis Griffin, Property Addressing Supervisor
ATTACHMENTS:	<ol> <li>Map of proposed Access Lane area</li> <li>Map of proposed Stay A Way area</li> <li>Map of proposed Peaceful Meadows Lane area</li> </ol>

#### SUMMARY OF REQUEST:

North Carolina General Statute 153A-239.1 requires the Board to hold a public hearing prior to assigning a new road name. On October 5, 2015 the Board set three public hearings to consider the naming of three roads (Access Lane, Stay A Way, Peaceful Meadows Lane). The road name assignment is required by the Henderson County Property Addressing Ordinance (Chapter 41) and will avoid possible confusion when responding to emergency situations.

Staff has received consent from 100% of the affected property owners meeting our ordinance requirement. Staff posted signs in the affected area regarding the public hearing and advertised the public hearing in a local newspaper.

#### **BOARD ACTION REQUESTED:**

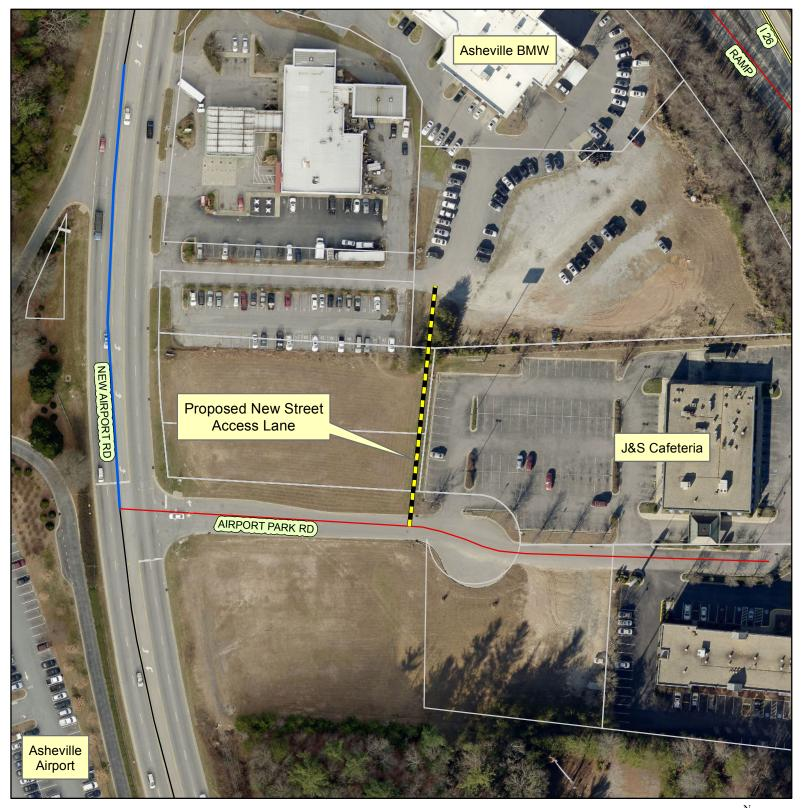
The Board must hold three hearings to consider the proposed road name changes. A suggested motion to approve each road name assignment has been provided below.

#### **Suggested Motion:**

I move the Board approve the road name assignments as indicated on the attached maps for the following roads;

Access Lane, Stay A Way, and Peaceful Meadows Lane.

## Proposed New Street Name Access Lane





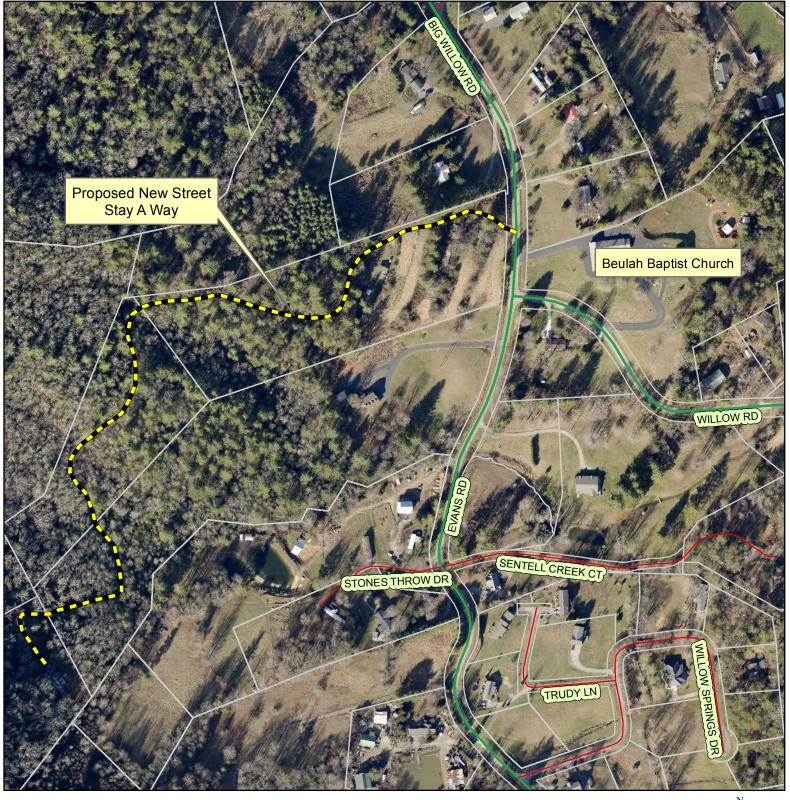
otherwise distributed) is provided as is, without any warranties, including the warranties of merchantability or of finess for a particular purpose. Henderson County and its employees make n warranties or guarantees, either expressed or implied. Use of the information or data subscribed, purchased or of therwise distribute whether in hard copy or digital media, shall be at the user's own risk.

150 100 25 50 Feet

1 inch = 100 feet

Map created by Curtis Griffin Henderson County Planning Departme 09/22/2015

## Proposed New Street Name Stay A Way





HENDERSON COUNTY

Direkte Disclude by is provided as is, which all wantaline including the warranties of merchantability or of fibress for a particular purpose. Henderson County and its employees make warranties or guarantees, either expressed or implied. Use of information or data subscribed, purchased or otherwise distribut whether in hard copy or digital media, shall be at the user's or risk.

0 80 160 320 480 Feet

1 inch = 300 feet

Map created by Curtis Griffin Henderson County Planning Department 09/22/2015


# Proposed New Street Name Peaceful Meadows Lane







omenvike distributeo) is provided as is, winout any warrannes including the warranties of merchantability or of fibress for a particular purpose. Henderson County and its employees make warranties or guarantees, either expressed or implied. Use of the information or data subscribed, purchased or otherwise distribute whether in hard copy or digital media, shall be at the user's ow risk.



Map created by Curtis Griffin Henderson County Planning Departmer 09/22/2015