REQUEST FOR BOARD ACTION

HENDERSON COUNTY BOARD OF COMMISSIONERS

MEETING DATE: October 5, 2015

SUBJECT: Set Three Public Hearings for Assignment of New Road Names

PRESENTER: Curtis Griffin, Property Addressing

ATTACHMENTS: 1. Map of Access Lane

2. Map of Stay A Way

3. Map of Peaceful Meadows Lane

SUMMARY OF REQUEST:

The naming of streets is required by the Henderson County Property Addressing Ordinance (Chapter 41) when an unnamed street has at least 3 or more homes accessed off it. Assignment of road names avoids possible confusion when responding to emergency situations.

North Carolina General Statute and the Property Addressing Ordinance require the Board to hold a public hearing prior to assigning a new road name. A separate public hearing is required to name each of the three un-named streets. The Property Addressing Office has obtained the agreement of 100% of the property owners along each of these proposed streets for the following proposed names:

- 1. Access Lane
- 2. Stay A Way
- 3. Peaceful Meadows Lane

BOARD ACTION REQUESTED:

Staff requests the Board set three consecutive public hearings for Monday, November 2, 2015 at 5:30 p.m. for the purpose of new road name assignments. The Board may take action after conducting the hearings.

Suggested Motion: I move the Board set three public hearings for Monday November 2, 2015 at 5:30 p.m. for the purpose of new road name assignments.


Proposed New Street Name Access Lane



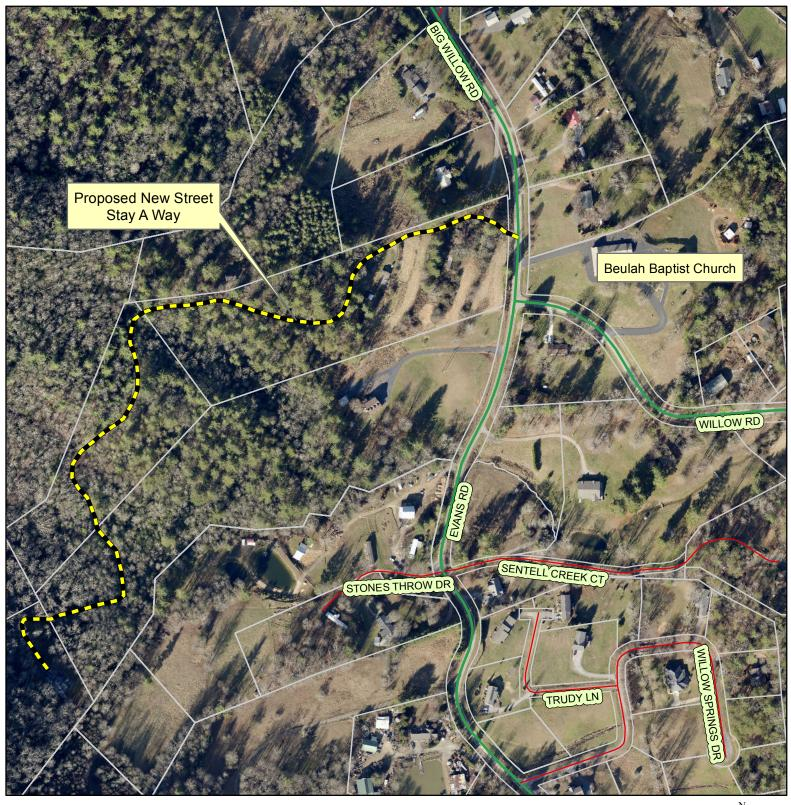




All information of reals provised (whener subscribed, purchase) of otherwise distributed) is provided as is, without any warranties, including the warranties of merchantability or of threes for a particular purpose. Henderson County and its employees make no warranties or guarantiese, either expressed or implied. Use of information or data subscribed, purchased or otherwise distributed, whether in hard copy or rigidal media, shall be at the user's own right.



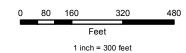
Proposed New Street Name Stay A Way







All information or data provided (whether subscribed, purchased of otherwise distributed) is provided as is, without any warranties, including the warranties of merchantability or of Stress for a particular purpose. Henderson County and lis employees make ne warranties or guaranties, other expressed or implied. Use of the information or data subscribed, purchased or otherwise distributed whether in hard copy or digital media, shall be at the user's own risk.



Proposed New Street Name Peaceful Meadows Lane







